

Midlothian and Chester Campuses

# Municipal Separate Storm Sewer System Annual Report

For

General Permit No. VAR040110

Permit Year

## July 1, 2018 through June 30, 2019

This annual report is submitted in accordance with 9VAC25-890-40 as part of the requirement for permit coverage to discharge stormwater to surface waters of the Commonwealth of Virginia consistent with the VAR04 General Permit effective per letter dated November 1, 2018.

Submitted: September 30, 2019



## TABLE OF CONTENTS

1.0 GENERAL ANNUAL REPORTING REQUIREMENTS	1
1.1. General Information (Part I.D.2.a)	1
1.2. Reporting Period (Part I.D.2.b)	1
1.3. Signed Certification (Part I.D.2.c)	1
1.4. Reporting for MCMs #1 - #6 (Part I.D.2.d)	1
1.5. Evaluation of the MS4 Program Implementation (Part I.D.2.e)	2
2.0 MINIMUM CONTROL MEASURES	3
2.1. MCM #1: Public Education and Outreach	3
2.1.1. High Priority Stormwater Issues (Part I.E.1.g(1))	3
2.1.2. High Priority Stormwater Issue Communication Strategies (Part I.E. 1.g(2))	3
2.1.3. MCM #1 Evaluation (Part I.D.2.e)	3
2.2. MCM #2: Public Involvement and Participation	4
2.2.1. Public Input Summary (Part I.E.2.f(1))	4
2.2.2. MS4 Program Webpage (Part I.E.2.f(2))	4
2.2.3. Public Involvement Activities Implemented (Part I.E.2.f(3))	4
2.2.4. Public Involvement Activity Metric and Evaluation (Part I.E.2.f(4))	5
2.2.5. MS4 Collaboration (Part I.E.2.f(5))	
2.2.6. MS4 Program Plan BMP Measurable Goals	6
2.2.7. MCM #2 Evaluation (Part I.D.2.e)	6
2.3. MCM #3: Illicit Discharge Detection and Elimination	
2.3.1. MS4 Map and Information Table (Part I.E.3.e(1))	
2.3.2. Dry Weather Screening (Part I.E.3.e(2))	7
2.3.3. Illicit Discharges (Part I.E.3.e(3))	
2.3.4. MS4 Program Plan BMP Measurable Goals	8
2.3.5. MCM #3 Evaluation (Part I.D.2.e)	8
2.4. MCM #4: Construction Site Stormwater Runoff Control	
2.4.1. Implementation of Standards and Specifications (Part I.E.4.a(3))	9
2.4.1.1. Conforming Land Disturbance Projects (Part I.E.4.d(1)(a))	
2.4.1.2. Non-Conforming Land Disturbance Projects (Part I.E.4.d(1)(b))	9
2.4.2. Site Stormwater Runoff Inspections (Part I.E.4.d(2))	9
2.4.3. Enforcement Actions (Part I.E.4.d(3))	10
2.4.4. MCM #4 Evaluation (Part I.D.2.e)	10
2.5. MCM #5: Post-Construction Stormwater Management	11
2.5.1. Implementation of Standards and Specifications (Part I.E.5.a(3))	11
2.5.2. Stormwater Management Facility Inspections (Part I.E.5.i(2))	11
2.5.3. Stormwater Management Facility Maintenance (Part I.E.5.i(3))	11
2.5.4. Virginia Construction Stormwater General Permit Database (Part I.E.5.i(4))	12
2.5.5. DEQ BMP Warehouse (Part I.E.5.i(5))	12





2.5.6. MS4 Program Plan BMP Measurable Goals	13
2.5.7. MCM #5 Evaluation (Part I.D.2.e)	13
2.6. MCM #6: Pollution Prevention and Good Housekeeping	14
2.6.1. Operational Procedures (Part I.E.6.q(1))	14
2.6.2. Newly Developed SWPPPs (Part I.E.6.q(2))	14
2.6.3. Modified or Delisted SWPPPs (Part I.E.6.q(3))	15
2.6.4. Newly Developed Nutrient Management Plans (Part I.E.6.q(4))	15
2.6.4.1. Nutrient Management Plan Acreage (Part I.E.6.q(4)(a))	15
2.6.4.2. Nutrient Management Plan Approval Date (Part I.E.6.q(4)(b))	15
2.6.5. Training Events (Part I.E.6.q(5))	16
2.6.5.1. Training Dates (Part I.E.6.q(5)(a))	16
2.6.5.2. Quantity Trained (Part I.E.6.q(5)(b))	16
2.6.5.3. Training Objective (Part I.E.6.q(5)(c))	16
2.6.6. MS4 Program Plan BMP Measurable Goals	17
2.6.7. MCM #6 Evaluation (Part I.D.2.e)	18
3.0 TMDL SPECIAL CONDITIONS	
3.1. Chesapeake Bay TMDL Action Plan	
3.1.1. BMPs Implemented and Estimated POC Reductions (Part II.A.13.a)	
3.1.2. Nutrient Credits (Part II.A.13.b)	
3.1.3. POC Cumulative Reduction Progress (Part II.A.13.c)	20
3.1.4. Next Reporting Period Planned BMPs (Part II.A.13.d)	21
3.1.5. Chesapeake Bay TMDL Action Plan Measurable Goals	21
3.1.6. Chesapeake Bay TMDL Action Plan Implementation Evaluation (Part I.D.2.e)	21
3.2. Local TMDL Action Plan	
3.2.1. No Local TMDL Implementation (Part II.B.9)	22

## **APPENDICES**

Appendix A: Documentation of Public Education and Outreach Activities Appendix B: Documentation of Public Involvement Activities





## TABLES

Table 1:	Summary of MS4 Program Plan Changes	2
Table 2:	High Priority Stormwater Issues	3
Table 3:	Public Input or Complaints and Responses	4
Table 4:	Public Involvement Activities Implemented	5
Table 5:	MS4 Program Plan BMP Measurable Goals for MCM #2	6
Table 6:	Illicit Discharges	7
Table 7:	MS4 Program Plan BMP Measurable Goals for MCM #3	
Table 8:	Project(s) Not in Conformance with Approved Standards and Specifications	9
Table 9:	Maintenance Activities Performed on Stormwater Management Facilities	.11
Table 10:	MS4 Program Plan BMP Measurable Goals for MCM #5	.13
Table 11:	Good Housekeeping Operational Procedures Developed or Modified	.14
Table 12:	New SWPPPs Developed	.14
Table 13:	SWPPPs Modified or Delisted	.15
Table 14:	New Turf and Landscape Nutrient Management Plans	.16
Table 15:	Training Events	.16
Table 16:	MS4 Program Plan BMP Measurable Goals for MCM #6	.17
Table 17:	2018-2019 Chesapeake Bay TMDL Action Plan POC Reductions	.19
Table 18:	2019 – 2023 Chesapeake Bay TMDL Action Plan Implementation Schedule	.20
Table 19:	Chesapeake Bay TMDL Action Plan BMPs Planned for 2019-2020	.21
Table 20:	Chesapeake Bay TMDL Action Plan Measurable Goals	.21

## ACRONYMS

BMP	Best Management Practices
DEQ	Virginia Department of Environmental Quality
IDDE	Illicit Discharge Detection and Elimination
MCM	Minimum Control Measure
MS4	Municipal Separate Storm Sewer System
POC	Pollutants of Concern
SWPPP	Stormwater Pollution Prevention Plan
TMDL	Total Maximum Daily Load
VPDES	Virginia Pollution Discharge Elimination System
WLA	Wasteload Allocation





## **1.0 GENERAL ANNUAL REPORTING REQUIREMENTS**

## **1.1. General Information (Part I.D.2.a)**

Permitee Name: John Tyler Community College

System Name: Virginia Community College System

Permit Number: VAR040110

## **1.2. Reporting Period (Part I.D.2.b)**

The reporting period for which the annual report is being submitted:

July 1, 2018 through June 30, 2019

## **1.3. Signed Certification (Part I.D.2.c)**

A signed certification as per Part III K:

"I certify under penalty of law that this document and all attachments were prepared under my direction or supervision in accordance with a system designed to ensure that qualified personnel properly gather and evaluate the information submitted. Based on my inquiry of the person or persons who manage the system, or those persons directly responsible for gathering the information, the information submitted is, to the best of my knowledge and belief, true, accurate, and complete. I am aware that there are significant penalties for submitting false information, including the possibility of fine and imprisonment for knowing violations."

Printed Name: Greg Dunaway

Title: Director of Facilities and Safety

Date: 09/30/2019 Signature:

## 1.4. Reporting for MCMs #1 - #6 (Part I.D.2.d)

Include information for each annual reporting item specified in Part I.E:

Reporting information for each Minimum Control Measure is provided in Section 2.0.





## 1.5. Evaluation of the MS4 Program Implementation (Part I.D.2.e)

An evaluation of the MS4 program implementation, including a review of each MCM to determine the MS4 program's effectiveness and whether changes to the MS4 Program Plan are necessary:

An evaluation for each Minimum Control Measure is provided in Section 2.0. Changes that are necessary to be made to the MS4 Program Plan are summarized in Table 1.

Table 1: Summary of MS4 Program Plan Changes





## 2.0 MINIMUM CONTROL MEASURES

## 2.1. MCM #1: Public Education and Outreach

## 2.1.1. High Priority Stormwater Issues (Part I.E.1.g(1))

<u>A list of high-priority stormwater issues addressed in the public education and outreach program:</u>

A list of high-priority stormwater issues addressed in public education and outreach program is provided in Table 2.

**2.1.2. High Priority Stormwater Issue Communication Strategies (Part I.E. 1.g(2))** A list of strategies used to communicate each high-priority stormwater issue:

A list of strategies used to communicate each high-priority stormwater issue is provided in Table 2. Appendix A includes documentation of the communication efforts described in Table 2.

Та	Table 2: High Priority Stormwater Issues			
#	Stormwater Issue	Strategy	Communication	Completion Status
1	Public education of stormwater runoff	Media materials	Brochure distributed via email	🛛 Yes 🗆 No
2	TMDLs and Local Impaired Waters	Speaking Engagements	Verbal tour	🛛 Yes 🗆 No
3	Pollution Prevention	Signage	Storm drain markers	🖾 Yes 🗆 No

## 2.1.3. MCM #1 Evaluation (Part I.D.2.e)

Review the MCM to determine the MS4 Program's effectiveness and whether or not changes to the MS4 Program Plan are necessary:

Were all MCM #1 communications accomplished to the intended public audience indicated in the MS4 Program Plan?  $\boxtimes$  Yes (Effective)  $\square$  No (Ineffective)

If any communications were determined to be ineffective, describe changes necessary to the MS4 Program. Include the response in Section 1.5.





## 2.2. MCM #2: Public Involvement and Participation

## 2.2.1. Public Input Summary (Part I.E.2.f(1))

A summary of any public input on the MS4 program received (including stormwater complaints) and responses:

Were any MS4 Program inputs or stormwater complaints received from the public?  $\Box$  Yes (Refer to Table 3)  $\boxtimes$  No

If yes, were responses provided?  $\Box$  Yes (Refer to Table 3)  $\Box$  No

 Table 3: Public Input or Complaints and Responses

:

Input/Complaint

Response:

#### 2.2.2. MS4 Program Webpage (Part I.E.2.f(2))

A webpage address to the MS4 program and stormwater website:

The webpage address is https://www.jtcc.edu/about/sustainability-at-jtcc/ for MS4 Program documents and https://www.jtcc.edu/about/safety-security/hazardous-spill for reporting IDDEs.

2.2.3. Public Involvement Activities Implemented (Part I.E.2.f(3))

A description of the public involvement activities implemented:

A description of the implemented public involvement activities is provided in Table 4.





## 2.2.4. Public Involvement Activity Metric and Evaluation (Part I.E.2.f(4))

<u>A report of the metric as defined for each activity and an evaluation as to whether or not the activity is beneficial to improving water quality:</u>

A report of the metric as defined for each activity and an evaluation as to whether or not the activity is beneficial to improving water quality is provided in Table 4. Appendix B includes documentation of the public involvement activities.

Table 4: Public Involvement Activities Implemented			
Activity Description	Metric	Collaboration	Beneficial
Bryan Park Stream Clean-up Event (3/30/19)	13 students	No	🛛 Yes 🗆 No
Bryan Park Stream Clean up Event (4/13/19)	13 students	No	🖾 Yes 🗆 No
Promoted Clean the Bay Day (5/25/19)	All students, faculty & staff	No	🛛 Yes 🗆 No
VCCS Administrative Services Conferences MS4 Presentations (10/30/2018 & 06/05/2018)	1	No	⊠ Yes □ No

## 2.2.5. MS4 Collaboration (Part I.E.2.f(5))

The name of other MS4 permittees collaborated with in the public involvement opportunities:

If applicable, the name of other MS4 permittees collaborated with for any of the public involvement opportunities are provided in Table 4.





## 2.2.6. MS4 Program Plan BMP Measurable Goals

The MS4 Program Plan BMPs measurable goals are provided in Table 5.

Table 5: MS4 Program Plan BMP Measurable Goals for MCM #2			
BMP	Measurable Goal	Completeness Status	
2.1	Was documentation of the public input or complaints on the MS4 program and MS4 Program Plan maintained?	□ Yes □ No	
2.1	Is the effective MS4 permit and coverage letter on the webpage?	<ul><li>Not Applicable</li><li>Yes</li><li>No</li></ul>	
2.1	Is the most current MS4 Program Plan on the webpage?	⊠ Yes □ No	
2.1	Is the annual report for each year of the term covered by this permit no later than 30 days after submittal to the department on the webpage?	<ul> <li>□ Yes</li> <li>□ No</li> <li>⊠ Not Applicable</li> <li>(First permit year.)</li> </ul>	
2.1	Is there a mechanism for the public to report potential illicit discharges, improper disposal or spills to the MS4, complaints regarding land disturbing activities or other potential stormwater pollution concerns on the webpage?	⊠ Yes □ No	
2.1	Is there a method for how the public can provide input of the MS4 Program Plan on the webpage?	⊠ Yes □ No	
2.1	Is the latest Virginia Community College System Annual Standards and Specifications on the webpage?	⊠ Yes □ No	

## 2.2.7. MCM #2 Evaluation (Part I.D.2.e)

<u>Review the MCM to determine the MS4 Program's effectiveness and whether or not changes to the MS4 Program Plan are necessary:</u>

Were all MCM #2 responses Yes or Not Applicable?

 $\Box$  Yes (Effective)  $\Box$  No (Ineffective)  $\boxtimes$  No (The MS4 permit and coverage letter was placed on the website outside the reporting year. The Program is still effective.)

If any items are determined to be ineffective, describe changes necessary to the MS4 Program. Include the response in Section 1.5.





## 2.3. MCM #3: Illicit Discharge Detection and Elimination

## 2.3.1. MS4 Map and Information Table (Part I.E.3.e(1))

A confirmation statement that the MS4 map and information table have been updated to reflect any changes to the MS4 occurring on or before June 30 of the reporting year:

Were the MS4 storm sewer map and outfall information table updated to reflect any changes to the MS4 occurring on or before June 30 of the reporting year?  $\boxtimes$  Yes  $\square$  No

## 2.3.2. Dry Weather Screening (Part I.E.3.e(2))

The total number of outfalls screened during the reporting period as part of the dry weather screening program:

Were outfalls screened during the reporting period?  $\boxtimes$  Yes  $\square$  No

The number of outfalls screened during the reporting yard as part of the dry weather screening program is 11. This represents 100% of the total outfalls.

## 2.3.3. Illicit Discharges (Part I.E.3.e(3))

A list of illicit discharges to the MS4 including spills reaching the MS4:

Were there any illicit discharges to the MS4 including spills reaching the MS4? □ Yes (Refer to Table 6) ⊠ Not Applicable (No illicit discharges.)

#### Table 6: Illicit Discharges

Illicit Discharge

Part I.E.3.e(3)(a) Source:

Part I.E.3.e(3)(b) Date Observed & Date Reported:

Part I.E.3.e(3)(c) Detected during Screening, Reported by Public or Other (Describe):

Part I.E.3.e(3)(d) Investigation Resolution:

Part I.E.3.e(3)(e) Description of Follow-up Activities:

Part I.E.3.e(3)(f) Date Investigation Closed:





## 2.3.4. MS4 Program Plan BMP Measurable Goals

The MS4 Program Plan BMPs measurable goals are provided in Table 7.

Table	Table 7: MS4 Program Plan BMP Measurable Goals for MCM #3			
BMP	Measurable Goal	<b>Completeness Status</b>		
3.1	Was a GIS compatible shapefile submitted to DEQ?	⊠ Yes □ No		
3.1	Was written notification provided to any downstream adjacent MS4 of any known interconnection established or discovered during the permit reporting year?	<ul> <li>□ Yes</li> <li>⊠ Not Applicable</li> <li>(No new or discovered)</li> <li>□ No</li> </ul>		
3.2	Did all students, faculty and staff have access to the Standards of Conduct for Employees and the Student Handbook for Students?	⊠ Yes □ No		
3.3	Were illicit discharge detection and elimination procedures implemented, enforced and documentation maintained?	⊠ Yes □ No		

## 2.3.5. MCM #3 Evaluation (Part I.D.2.e)

<u>Review the MCM to determine the MS4 Program's effectiveness and whether or not changes to the MS4 Program Plan are necessary:</u>

Were all MCM #3 responses Yes or Not Applicable? ⊠ Yes (Effective) □ No (Ineffective)

If any items are determined to be ineffective, describe changes necessary to the MS4 Program. Include the response in Section 1.5.





## 2.4. MCM #4: Construction Site Stormwater Runoff Control

## 2.4.1. Implementation of Standards and Specifications (Part I.E.4.a(3))

The MS4 implements a construction site stormwater runoff program in accordance with the most recent DEQ approved Standards and Specifications in compliance with the Virginia Erosion and Sediment Control Law and Virginia Erosion and Sediment Control Regulations.

## 2.4.1.1. Conforming Land Disturbance Projects (Part I.E.4.d(1)(a))

A confirmation statement that land disturbing projects that occurred during the reporting period have been conducted in accordance with the current department approved standards and specifications for erosion and sediment control:

Were all land disturbing projects that occurred during the reporting period conducted in accordance with the current department approved standards and specifications for erosion and sediment control?

⊠ Yes □ No (Refer to Table 8) □ Not Applicable (No land disturbing projects)

#### 2.4.1.2. Non-Conforming Land Disturbance Projects (Part I.E.4.d(1)(b))

If one or more of the land disturbing projects were not conducted with the department standards and specifications, an explanation as to why the projects did not conform to the approved standards and specifications:

If no is checked above, an explanation as to why a project did not conform to the approved standards and specifications are provided in Table 8.

#### Table 8: Project(s) Not in Conformance with Approved Standards and Specifications

Project Name:

Explanation:

## **2.4.2. Site Stormwater Runoff Inspections (Part I.E.4.d(2))** Total number of inspections conducted:

The total number of site stormwater runoff inspections conducted for regulated land disturbance activities in accordance with the most recent DEQ approved Standards and Specifications is 27.





## 2.4.3. Enforcement Actions (Part I.E.4.d(3))

The total number and type of enforcement actions implemented:

The total number of enforcement actions implemented is 1.

The total number of Notices of Violation (Red flags) issued is 1.

The total number of Stop Work Orders (Black flags) issued is 0.

## 2.4.4. MCM #4 Evaluation (Part I.D.2.e)

<u>Review the MCM to determine the MS Program's effectiveness and whether or not changes</u> to the MS4 Program Plan are necessary:

Was the response to whether all land disturbing projects that occurred during the reporting period conducted in accordance with the current department approved standards and specifications for erosion and sediment control Yes?  $\boxtimes$  Yes (Effective)  $\square$  No (Ineffective)

If any items are determined to be ineffective, describe changes necessary to the MS4 Program. Include the response in Section 1.5.





## 2.5. MCM #5: Post-Construction Stormwater Management

## 2.5.1. Implementation of Standards and Specifications (Part I.E.5.a(3))

The MS4 implements the most recent DEQ approved standards and specifications and a stormwater management facility inspection and maintenance program in accordance with Part I.E.5.b.

#### 2.5.2. Stormwater Management Facility Inspections (Part I.E.5.i(2))

Total number of inspections conducted on stormwater management facilities owned or operated by the permittee:

Were inspections conducted on stormwater management facilities during the reporting year?  $\boxtimes$  Yes  $\square$  No

The total number of inspections conducted on stormwater management facilities are 32.

## 2.5.3. Stormwater Management Facility Maintenance (Part I.E.5.i(3))

A description of significant maintenance, repair, or retrofit activities performed on the stormwater management facilities owned or operated by the permittee to ensure it continues to perform as designed. This does not include routine activities such as grass mowing or trash collection:

Were significant maintenance, repair, or retrofit activities performed on any stormwater management (SWM) facilities during the reporting year?

 $\Box$  Yes  $\Box$  No  $\boxtimes$  Not Applicable (No significant maintenance required)

If yes, a description of significant maintenance, repair, or retrofit activities performed on the stormwater management facilities owned or operated by the MS4 to ensure it continues to perform as designed is provided in Table 9.

Table 9: Maintenance Activities Performed on Stormwater Management Facilities		
Stormwater Management Facility	Significant Maintenance Activity	





**2.5.4. Virginia Construction Stormwater General Permit Database (Part I.E.5.i(4))** A confirmation statement that the permittee submitted stormwater management facility information through the Virginia Construction Stormwater General Permit database for those land disturbing activities for which the permittee was required to obtain coverage under the General VPDES Permit for Discharges of Stormwater from Construction Activities in accordance with Part I E 5 f or a statement that the Permittee did not complete any projects requiring coverage under the General VPDES Permit for Discharges of Stormwater form Construction Activities:

Stormwater management facility information for stormwater facilities installed after July 1, 2014 was submitted through the Virginia Construction Stormwater General Permit database for land disturbing activities requiring a General VPDES Permit for Discharges of Stormwater from Construction Activities?

 $\Box$  Yes  $\Box$  No  $\boxtimes$  Not Applicable (Not a VSMP Authority)

## 2.5.5. DEQ BMP Warehouse (Part I.E.5.i(5))

A confirmation statement that the permittee electronically reported BMPs using the DEQ BMP Warehouse in accordance with Part I E 5 g and the date on which the information was submitted:

No later than October 1 of each year, stormwater management facilities and BMPs implemented to meet a TMDL load reduction between July 1 and June 30 of each year were electronically reported using the DEQ BMP Warehouse for any practices not reported in accordance with Part I.E.5.f (requirement 2.5.4) including stormwater management facilities from land disturbing activities less than one acre in accordance with the Chesapeake Bay Preservation Act regulations and for which a General VPDES Permit for Discharges of Stormwater from Construction Activities was not required?

 $\Box \text{ Yes, } \underline{\text{Date Submitted}}: \qquad \Box \text{ No } \boxtimes \text{ Not Applicable (No SWM facilities constructed} \\ \text{ or BMPs implemented.)}$ 





## 2.5.6. MS4 Program Plan BMP Measurable Goals

The MS4 Program Plan BMPs measurable goals are provided in Table 10.

Table 10: MS4 Program Plan BMP Measurable Goals for MCM #5			
BMP	Measurable Goal	<b>Completeness Status</b>	
5.1	Was the post-construction stormwater management inspection and maintenance program implemented in accordance with approved standards and specifications?	⊠ Yes □ No	
5.2	Was the stormwater management facility tracking database updated?	<ul> <li>Yes (In accordance</li> <li>w/ new MS4 General</li> <li>Permit)</li> <li>Not Applicable (No</li> <li>new or discovered)</li> <li>No</li> </ul>	

## 2.5.7. MCM #5 Evaluation (Part I.D.2.e)

<u>Review the MCM to determine the MS4 program's effectiveness and whether or not changes to the MS4 Program Plan are necessary:</u>

Were all MCM #5 responses Yes or Not Applicable? ⊠ Yes (Effective) □ No (Ineffective)

If any items are determined to be ineffective, describe changes necessary to the MS4 Program. Include the response in Section 1.5.





## 2.6. MCM #6: Pollution Prevention and Good Housekeeping

## 2.6.1. Operational Procedures (Part I.E.6.q(1))

<u>A summary of any operational procedures developed or modified in accordance with Part I E 6 a during the reporting period:</u>

Were any operational procedures developed or modified in accordance with Part I E 6 a during the reporting period?

 $\boxtimes$  Yes (Refer to Table 11)  $\square$  No  $\square$  Not Applicable (No modifications required.)

Table 11: Good Housekeeping Operational Procedures Developed or Modified

1. Training was changed from annually to biennially.

2. The training quiz was removed from the program as a tool to measure effectiveness.

3. The requirements for modifying the Program was removed in accordance with the 2019-2023 MS4 General Permit.

4. The language was changed to better explain the difference between a good housekeeping action that prevents an IDDE versus a reportable IDDE, which forms to use, who to report to in each scenario and when.

5. Updated sources that are not considered IDDEs in accordance with new regulatory definitions.

6. Added to and expanded on several operation and maintenance procedures, added a maintenance schedule language and commonly generated pollutants list.

7. Updated several waste management disposal procedures pertinent to new regulatory requirements.

## 2.6.2. Newly Developed SWPPPs (Part I.E.6.q(2))

<u>A summary of any new SWPPPs developed in accordance Part I E 6 c during the reporting period:</u>

Were any new SWPPPs developed in accordance Part I E 6 c during the reporting period?  $\Box$  Yes (Refer to Table 12)  $\Box$  No  $\boxtimes$  Not Applicable (No new high priority facilities)

Table 12: New SWPPPs Developed	
SWPPP Name	SWPPP Address





## 2.6.3. Modified or Delisted SWPPPs (Part I.E.6.q(3))

<u>A summary of any new SWPPPs modified in accordance with Part I E 6 f or the rationale of any high priority facilities delisted in accordance with Part I E 6 h during the reporting period:</u>

Were any new SWPPPs modified after an unauthorized discharge, release or spill reported?  $\Box$  Yes (Refer to Table 13)  $\Box$  No  $\boxtimes$  Not Applicable (No modification required.)

Were any high priority facilities delisted in accordance with Part I.E.6.h during the reporting period?

 $\Box$  Yes (Refer to Table 13)  $\Box$  No  $\boxtimes$  Not Applicable (No high priority facilities delisted)

If yes, rationale is provided for any high priority facilities delisted in accordance with Part I.E.6.h during the reporting period in Table 13.

Table 13: SWPPPs Modified or Delisted		
SWPPPs Modified/Delisted Rationale for Delisting		

## 2.6.4. Newly Developed Nutrient Management Plans (Part I.E.6.q(4))

A summary of new turf and landscape nutrient management plans developed:

Were any new turf and landscape nutrient management plans developed?
☑ Yes (Refer to Table 14) □ No □ Not Applicable (Does not apply any nutrients.)

## 2.6.4.1. Nutrient Management Plan Acreage (Part I.E.6.q(4)(a))

If yes is checked above, the location and the total acreage of each land area:

If yes is checked above, the location and total acreage of the land area for any newly developed nutrient management plan is provided in Table 14.

**2.6.4.2.** Nutrient Management Plan Approval Date (Part I.E.6.q(4)(b)) The date of the approved nutrient management plan:

If yes is checked above, the approval date of any newly developed nutrient management plan is provided in Table 14.





Table 14: New Turf and Landscape Nutrient Management Plans					
Location Total Acreages Date Approved					
800 Charter Colony Parkway, Midlothian, VA 23114	20.01	12/31/2018			
13101 Jefferson Davis Highway, Chester, VA 23831	14.85	12/31/2018			

## 2.6.5. Training Events (Part I.E.6.q(5))

<u>A list of the training events conducted in accordance with Part I.E.6.m, including the following information:</u>

Was training conducted?

 $\boxtimes$  Yes (Refer to Table 15)  $\square$  No  $\square$  Not Applicable (Not required this reporting year.)

If yes is checked above, a list of training events conducted in accordance with Part I.E.6.m is provided in Table 15.

## 2.6.5.1. Training Dates (Part I.E.6.q(5)(a))

The date of the training event:

If yes is checked above, the date of the training event is provided in Table 15.

## 2.6.5.2. Quantity Trained (Part I.E.6.q(5)(b))

The number of employees who attended the training event:

If yes is checked above, the number of employees who attended the training event is provided in Table 15.

## **2.6.5.3. Training Objective (Part I.E.6.q(5)(c))** The objective of the training event:

If yes is checked above, the objective of the training event is provided in Table 15.

Table 15:	Training Events		
Date	# of Attendees	Training Objective	
03/19/19	10	Illicit Discharge Detection and Pollution Prevention Training	
04/25/19	43	Illicit Discharge Detection	
06/12/19	13	Illicit Discharge Detection and Pollution Prevention Training	





## 2.6.6. MS4 Program Plan BMP Measurable Goals

The MS4 Program Plan BMPs measurable goals are provided in Table 16.

Table	Table 16: MS4 Program Plan BMP Measurable Goals for MCM #6				
BMP	Measurable Goal	Completeness Status			
6.1	Was good housekeeping and pollution prevention biennial training conducted this reporting year?	<ul> <li>Yes</li> <li>Not Applicable</li> <li>(Not required this reporting year)</li> <li>No</li> </ul>			
6.2	Was the annual comprehensive compliance evaluation conducted?	⊠ Yes □ No			
6.2	Was the SWPPP reviewed within 30 days after an unauthorized discharge, release or spill reported?	<ul><li>☐ Yes</li><li>⊠ Not Applicable</li><li>☐ No</li></ul>			
6.2	Was the SWPPP updated within 90 days after an unauthorized discharge?	<ul><li>☐ Yes</li><li>⊠ Not Applicable</li><li>☐ No</li></ul>			
6.2	Were the MS4's properties reviewed this reporting year to determine if the properties meet the criteria of a high priority facility?	⊠ Yes □ No			
6.3	Was the nutrient management plan implemented through completion of application records?	<ul> <li>Yes</li> <li>Not Applicable</li> <li>(Not nutrients applied)</li> <li>No</li> </ul>			
6.4	Were all signed contracts executed with contract good housekeeping and pollution prevention language?	⊠ Yes □ No			
6.5	Did all signed contracts executed for pesticide and herbicide application maintain proof of certifications on file?	<ul> <li>□ Yes</li> <li>⊠ Not Applicable</li> <li>(No pesticide contracts.)</li> <li>□ No</li> </ul>			





	Did training occur and were proof of certifications maintained	🛛 Yes
6.6	on file for employees performing pesticide and herbicide	□ Not Applicable
	applications?	□ No

## 2.6.7. MCM #6 Evaluation (Part I.D.2.e)

<u>Review the MCM to determine the MS4 Program's effectiveness and whether or not</u> <u>changes to the MS4 Program Plan are necessary:</u>

Were all MCM #6 responses Yes or Not Applicable? ⊠ Yes (Effective) □ No (Ineffective)

If any items are determined to be ineffective, describe changes necessary to the MS4 Program. Include the response in Section 1.5.





## 3.0 TMDL SPECIAL CONDITIONS

## 3.1. Chesapeake Bay TMDL Action Plan

#### 3.1.1. BMPs Implemented and Estimated POC Reductions (Part II.A.13.a)

A list of BMPs implemented during the reporting period but not reported to the DEQ BMP Warehouse in accordance with Part I E 5 g and the estimated reduction of pollutants of concern achieved by each and reported in pounds per year:

Were any BMPs implemented during the reporting period but not reported to the DEQ BMP Warehouse in accordance with Part I.E.5.g?  $\boxtimes$  Yes (Refer to Table 17)  $\square$  No

The estimated reduction of pollutants of concern achieved by each BMP reported in pounds per year is provided in Table 17.

Table 17: 2018-2019 Chesapeake Bay TMDL Action Plan POC Reductions					
BMP #1: Street Sweeping Using the Mass Loading Approach					
Required pounds of material swept 189 lbs.					
Provided pounds of material swept	2,200 lbs.				
	TN (lbs./yr.) TP (lbs./yr.) TSS (lbs./yr.)				
Required 5% Reduction (lbs.) =	)= 2.74 .60 262.97				
Provided Reduction (lbs.) = 3.85 1.54 462.00					

## 3.1.2. Nutrient Credits (Part II.A.13.b)

If the permitee acquired credits during the reporting period to meet all or a portion of the required reductions in Part II A 3, A 4, or A 5, a statement that credits were acquired:

Were credits acquired during the reporting period to meet all or a portion of the required reductions in Part II A 3, A 4, or A 5?  $\Box$  Yes  $\boxtimes$  Not Applicable (No credits acquired.)





## 3.1.3. POC Cumulative Reduction Progress (Part II.A.13.c)

The progress, using the final design efficiency of the BMPs, toward meeting the required cumulative reductions for total nitrogen, total phosphorus, and total suspended solids:

The progress, using the final design efficiency of the BMPs, toward meeting the required 40% reductions for total nitrogen, total phosphorus, and total suspended solids is provided in Table 18.

Table	Table 18: 2019 – 2023 Chesapeake Bay TMDL Action Plan Implementation Schedule					
Step	General Description	Measurable Goal	Completion Date			
1	5% reduction requirement	Completed tracking	🛛 Yes (July 2019)			
1	complete. Evaluate lbs. swept.	documentation?	🗆 No			
2	5% reduction requirement complete. Make adjustments to frequency based on 2019 information obtained.	Completed tracking documentation with increase sweeping frequency?	July 2020			
3	5% reduction requirement complete. Determine if 40% can be achieved w/ street sweeping alone. If not, evaluate alternate means to achieve 40% reduction. Secure funding for future implementation of new BMPs. Revise Action Plan accordingly.	Completed tracking documentation. If required, revise Action Plan?	July 2021			
4	5% reduction requirement complete. Ensure means and methods are in place to meet 40% reduction including additional BMPs if necessary.	Completed tracking documentation and support documentation from any new BMPs employed to meet 40% reduction?	July 2022			
5	Complete 40% reduction requirement with selected means and methods.	Completed tracking documentation and support documentation from any new BMPs employed to meet 40% reduction?	July 2023			
6	Report on Chesapeake Bay TMDL 40% reduction achievement.	Recorded results in Annual Report?	October 2023			





## **3.1.4. Next Reporting Period Planned BMPs (Part II.A.13.d)**

A list of BMPs that are planned to be implemented during the next reporting period:

BMPs that are planned to be implemented during the next reporting period is provided in Table 19.

 Table 19: Chesapeake Bay TMDL Action Plan BMPs Planned for 2019-2020

1. Street Sweeping

#### **3.1.5.** Chesapeake Bay TMDL Action Plan Measurable Goals

The Chesapeake Bay TMDL Action Plan measurable goals are provided in Table 20.

Table	Table 20:         Chesapeake Bay TMDL Action Plan Measurable Goals				
BMP	Measurable Goal	Completeness Status			
1	Were public comments considered during the required 15-day comment period?	<ul> <li>□ Yes</li> <li>⊠ Not Applicable (Not required this reporting year)</li> <li>□ No</li> </ul>			
2	Were cost effective BMPs selected to support model quantification to achieve the required pollutant reductions?	⊠ Yes □ No			
3	Was the required pollutant reduction reached for this reporting year?	⊠ Yes □ No			

**3.1.6. Chesapeake Bay TMDL Action Plan Implementation Evaluation (Part I.D.2.e)** <u>Review the TMDL Special Condition to determine the Chesapeake Bay TMDL Action</u> <u>Plan's effectiveness and whether or not changes to the Chesapeake Bay TMDL Action Plan</u> <u>are necessary:</u>

Were all Chesapeake Bay TMDL Special Condition responses Yes or Not Applicable? ⊠ Yes (Effective) □ No (Ineffective)

If any items are determined to be ineffective, describe changes necessary to the MS4 Program. Include the response in Section 1.5.





## 3.2. Local TMDL Action Plan

## 3.2.1. James River Tidal Bacteria TMDL Implementation (Part II.B.9)

A summary of actions conducted to implement each local TMDL action plan:

A summary of actions conducted to implement the James River Tidal Bacteria TMDL is provided in Table 21.

Table 21: James River Tidal E.coli TMDL Action Plan Summary of Actions					
BMP	Summary of Actions	Progress Status			
1	Assess target audience's knowledge through quizzes at the end of training sessions, as described in JTCC's PEOP	Quizzes not conducted. Plan to remove this BMP in the May 2020 revision. Not an effective metric.			
2	Maintain Bacteria TMDL Action Plan on website	Completed			
3	Reported/observed potential bacteria illicit discharges resolved	Ongoing. None Observed.			
4	Screened outfalls with potential bacteria discharges investigated and resolved	Ongoing. None Observed.			
5	Publicly reported potential bacteria illicit discharges resolved	Ongoing. None Reported.			
6	Reported potential bacteria illicit discharges from construction activities resolved	Ongoing. None Reported.			
7	Ensure SWPPPs provided for applicable construction sites	Completed			
8	Verify land disturbance projects are compliant with VSMP Stormwater Management Regulations	Completed			
9	Annual inspection of all stormwater management facilities. Maintenance performed on facilities, as deemed necessary from inspection.	Completed			
10	Reduction, over time, of items of concern resulting from annual SWPPP inspections.	Yes. Plan to remove this BMP in the May 2020 revision.			
11	Increase, over time, in the "knowledge score" resulting from quizzes given during training events.	Quizzes not conducted. Plan to remove this BMP in the May 2020 revision.			
12	Elimination of bacteria related illicit discharges from contractor activity	Ongoing. None Reported.			
13	<ul> <li>Implementation of Action Plan BMPs beyond those described in the Minimum Control Measure BMPs</li> <li>Prohibition of Potential Sources</li> <li>Increased Frequency of Staff Training</li> <li>Enhanced Public Education and Outreach Plan</li> </ul>	Ongoing. Removed increased training in the Program Plan and plan to remove in May 2020 revision.			





Appendix A: Documentation of Public Education and Outreach Activities



#### Greetings JTCC Staff & Faculty,

As part of the college's ongoing education and outreach reference safety, please review the information below & attached.

#### Protecting our watersheds/What is MS4?

Do you know what MS4 stands for? It stands for Municipal Separate Storm Sewer Systems. Discharges from MS4s are regulated under the Virginia Storm Water Management Act, the Virginia Stormwater Management Program (VSMP), and the EPAs Clean Water Act. John Tyler Community College's storm water discharges are regulated under this federal and state program. As part of our permit responsibilities, JTCC submits an <u>MS4 Report</u> to the Virginia Department of Environmental Quality, to show that we are meeting our established BMP's (Best Management Practices).

#### What is a watershed?

A watershed is an area of land that drains all the streams and rainfall to a common outlet such as the outflow of a reservoir, mouth of a bay, or any point along a stream channel. The word watershed is sometimes used interchangeably with drainage basin or catchment. We all live in a watershed, and our individual actions can directly affect it. Pollutants that dump into our water ways not only contaminate our drinking water, but they also kill wildlife that inhabit the watershed.

#### What is JTCC's watershed?

All precipitation and water draining from the Midlothian Campus flows into Tomahawk Creek and then into the Swift Creek Reservoir. The Chester Campus drains in two directions. The east side of Chester Campus drains into Redwater Creek, a tributary of Proctors Creek, and ultimately to the James River. The west side of Chester Campus drains to Ashton Creek, a tributary of the Appomattox River. Both Chester and Midlothian watersheds flow into a larger watershed which is the Chesapeake Bay. The Chesapeake Bay Watershed covers 64,000 square miles and drains from six states, including the Commonwealth of Virginia.

#### What is JTCC doing?

Through <u>JTCC's MS4 program</u>, JTCC aims to be good environmental and community stewards by preventing pollution, providing resources for detecting/eliminating illicit discharges, and promoting awareness to our students, staff, and service region.

#### How can I help?

• Conserve water every day. Take shorter showers, fix leaks & turn off the water when not in use.

- Don't pour toxic household chemicals down the drain; take them to a hazardous waste center.
- Use hardy plants that require little or no watering, fertilizers or pesticides in your yard.
- Do not over apply fertilizers. Consider using organic or slow release fertilizers instead.
- Recycle yard waste in a compost pile & use a mulching mower.
- Use surfaces like wood, brick or gravel for decks & walkways; allows rain to soak in & not run off.
- Never pour used oil or antifreeze into the storm drain or the street.
- Pick up after your dog, and dispose of the waste in the toilet or the trash.
- Drive less—walk or bike; many pollutants in our waters come from car exhaust and car leaks.
- Report any illicit discharges
  - JTCC Chester Campus 804-796-4025
  - JTCC Midlothian Campus 804-897-6678
  - Chesterfield County 804-717-6161
  - VDOT-800-663-4188

#### **Additional Resources**

## https://jtcc.edu/about/sustainability-at-jtcc/ http://www.deq.virginia.gov/Programs/Water/StormwaterManagement.aspx http://water.epa.gov/action/weatherchannel/

Ms. Tanya Brown Assistant Director of College Safety & Security John Tyler Community College 800 Charter Colony Parkway Midlothian, Virginia, 23114 Midlo Office Phone: (804) 594-1414 Mobile Phone: (804) 638-0577 tbrown01@itcc.edu

JOHN Juler COMMUNITY COLLEGE

CONFIDENTIALITY NOTICE: This e-mail message, including any attachments, is for the sole use of the intended recipient(s) and may contain confidential and privileged information or otherwise be protected by law. Any access, use, disclosure or distribution of this email message by anyone other than the intended recipient(s) is unauthorized and prohibited. If you are not an intended recipient (or an agent acting on an intended recipient's behalf), please contact the sender by reply e-mail and immediately destroy all copies of the original message. Virus scanning is recommended on all email attachments.



Job No.: Job Name: 5 Location (Address): FHUN

In consideration of the privilege of touring the above referenced construction site, we the undersigned do hereby agree to hold harmless the

Owner: VCCS

Architect: Grim + Parker

	Please Print	
Visitor's Name	Representing	Date & Time In
Danie Linking	Ehs	2/28/19 10:10
Katie Capriro	EMS	2/28/19 10:10
JoHN DUGAN	EMIS	2/28/19 10:0
MARTY MONYPETET	BJO	2/28/19 10:10
Ann Sorensen	Natural of Health Sciences	2128/19 10:00
Tiffany Randall	MICRO / CHEMISTRY	2/28/19 10110
Jaime Hupp	Nursing	2/28/19 10:10
Rowing @ atradio	Nursing	2/28/19 10:10
Many Jun/	Mursting	2/28/19/01/0
Vanessa Tanner	Notural Sciences	2/28/19 10:10
Sara A Diaz	Drikore	2/28/19 11:00 Hm
Dan Swich	ECIM	3/1/19 250 pm
Sara A Diaz	Drencorc	3-4-12- 11:00 M
Dusell Suff	Opinen Rentalis	3-8-19-1343
Dan Swich	ECSM	3-8-19
LINDSAY ORIOLBS	KRISTIE GEE	3/14/19
Pela Orivir	n ll	n h



## **HOLD HARMLESS AGREEMENT**

Job No.:	3044						
Job Name:	JTCC	Bird	Nall	+ Michel	as Co	enter	
Location (Addr	ess): 13	101	Jeff	Davis	Hury	Chester	VA

In consideration of the privilege of touring the above referenced construction site, we the undersigned do hereby agree to hold harmless the

VCCS Owner: < Parker Germ 4 Architect:

Please Print				
Visitor's Name	or's Name Representing Date & 1			
apetto	TTCC Secenty	63-20-19		
Shanmy aller	JELC Georges	03-20-19		
Steve Duggel	TTCC Mecusity	03-20.19		
James Lyons	JTCC Security	03-20-19		
MAVISCIONUSON	Jtcc Security	03-20-19		
HCRudd	· Utcc Security	3.20-19		
Kevin Chambles	S JICC Fac, I dre	er 3-20-19		
Tara Bran	JACK.	3/20/8		
PANielle Molliner	4 JICC Security	3/20/19		
Glenn DAVIS	JICC security J	3-20-19		
Kenneth Bean	JTCC Security Service	·s 3.20.19		
BRIAN WELTEROTH	FLSA	3-20-19		
Josh mays	miller	3-20-19		
Keith Tench	Miller pipe line	3-26-19		



## **HOLD HARMLESS AGREEMENT**

Job No.:	3044		
Job Name:	JTCC		
Location (Ad	ddress): 13101	Jefferson Davis	Hussey.

In consideration of the privilege of touring the above referenced construction site, we the undersigned do hereby agree to hold harmless the

1 Jec. rcc Owner: \_\_\_\_ Parker Grimm NOD Architect:

Please Print				
Visitor's Name	Representing	Date & Time In		
John Svummerulle	Southeside Rey Mid Ctr	5/3/19 0820		
Jessica Will	STECCF	5/3/19 08:20		
Rugar Harp	Atlantic	h y		
AT	JTCC	Ex SS		
Brenda Miller	JTCC.	11 11		
Katle Stanhagen	JTCC	18 11		
Kosh R Dance	JTCC	53/6 10		
Rachel Brundo	NTCC	5/3/19		
Janna Cashello	JTCC	5319		
Laugen Ale	alliance Engineering	5/3/19		
USSICKMON	Sh. Dung	9319		
Cut It-	ACE	(1		
JOW W JAN	WILLS DETSWAT	5/3/19		
Bryan Jackowski	VICOM	5-10-19		
John Dyk	VICOM	5-10-19		
Doug Madison	C+W-TESCO	5-14-19		
M.F. BARY	era TBSC «	5-14-19		

## Donley's

## **HOLD HARMLESS AGREEMENT**

Job No.:	304						
Job Name:	JTC	ic	Ad	ditions			
Location (A	ddress):	1310	30	Jefferson	DAUB	Hway	

In consideration of the privilege of touring the above referenced construction site, we the undersigned do hereby agree to hold harmless the

Owner: VCCS srimm Architect:

	Please I	Print		
Visitor's Name	Represent	Representing		Time in
Ashley Pinney	John	Tyle	4-17-	-19,1:30
Laket Clarkson		1		/
Rebeca Parrott				
Arielle andrews				
Noelle C. Fulles				
Tap Balking		1		
Wanda Alved				
Che Boisseau				
amanda Carpente				1
Jevonte Blount				
-1		$\checkmark$		
David Strade	ABS/ J	TCC	5-7-1	9 10:00 am
Dom	ABS/I	Tee	5-7-F	7 10.00
DAVID BARKER	BEARIN	G	5/8	
STACEY KITCHEN	BEARD	NG	5/8	
Dennis Siming,	NYC	ion	5/9	
Michael Potts	MCON	И	5/9	



## **HOLD HARMLESS AGREEMENT**

Job No.: 3044	
Job Name: TTCC Chester	-
Location (Address):	

In consideration of the privilege of touring the above referenced construction site, we the undersigned do hereby agree to hold harmless the

 $\Gamma(r)$ Owner:

Architect: \_

Visitor's Name	Representing	Date & Time In
Hallrabith arang	e CCWA	5/16/19 11:05
Rynk Vann	CCWÁ	5/16/19/105
Mine fins	CEWA	5/16/19 11:0
Nick Langite	11	11
K. M. Ogden	CCWA	1', 11:06
Datalig Mered	M CCWA	5/16/19
Sonya Short	CCWA	5/16/19 11:07
Elizabeth Fillman	CCWA	5/10/19/108
ava Reedy	CCWA	5/16/19 11:08
herry Dorohue	ccus	5/16/9/11:08
Jessica Reed	CCWA	5116/19 11:08
MULE BRAY	CAN TESCO	5/28
Dave medisar	.11	5/28
MUSOR COX	4	5/28
Dennis Simmens	NYCan me	5/28.
DOVE MADISON	C4W-772800	5/38/19
MIKE ISRAY	C+W-TESCO	3/30/19

## Donley's

## HOLD HARMLESS AGREEMENT

Job No.:	
Job Name:	
Location (Address):	

In consideration of the privilege of touring the above referenced construction site, we the undersigned do hereby agree to hold harmless the

Owner: \_

Architect: \_

Please Print		
Representing	Da	ate & Time In
JICC		1 1
STCC	5/	30/19/000
JTCC		
		5-30-19 1110
		-
		Representing     Data       STCC     STCC       STCC     S       JTCC     S

## Donley's

## HOLD HARMLESS AGREEMENT

Job No.: Total	
Job Name: STCC Chester Bird = Dicholas	
Location (Address): 201 Tage 2010 2010 2010	
Location (Address): 310 FCREIGON DWISTLOV	

In consideration of the privilege of touring the above referenced construction site, we the undersigned do hereby agree to hold harmless the  $\sqrt{1000}$ 

Architect:

Owner:

Visitor's Name Representing Date 8 Not graph CCWA 5/23 Dava Newcomer CCWA 5/23 Des Surth CCWA 5/03 Som M'G CCWA 5/03 Dom M'G CCWA 5/2 Carol Luchsing CCWA 5/2 Desha Robinson CCWA 5/2 Desha Robinson CCWA 5/2 Desha Robinson CCWA 5/2 Desha Robinson CCWA 5/2	
Dana Newcomer CCWA 5/23 Des Smith CCWA 5/03 Joe Mood / Dom Milo CCWA 5/0 Dom Milo CCWA 5/0 Dom Ornouf CCWA 5/2 Carol Luchsinger CCWA 5/2 Josha Robinson CCWA 5/2 Manjag Hudgin CCWA 5/2	<b>Time In</b>
Dava Newcomer CCWA 5/23 Des Surth CCWA 5/03 Joe Moord / Down Milo CCWA 5/0 Down Milo CCWA 5/0 Down Ornduff CCWA 5/2: Carol Luchsinger CCWA 5/2: Nona Robinson CCWA 5/2: Manjke Hudgin CCWA 5/2	5/17
Joe Moord 5/03 Joe Moord 5/03 Down Mile CCWA 5/0 Down Orndaft CCWA 5/0 Carol Luchsinger CCWA 5/0 Josha Robinson CCWA 5/0 Manjag Hudgin CCWA 5/0	
Joe Moord John Mills CCWA 5/2 Down Orndaft CCWA 5/2 Carol Luchsinger CCWA 5/2 Josha Robinson CCWA 5/2 Manjag Hudging CCWA 5/2	115
Amon Orndaff CCUA 5/2: Carol Luchsinger CCWA 5/2: Josha Robinson CCWA 5/2 Manjag Hudgin CCWA 5/2	
Carol Luchsinger ICWA 5/2 Josha Robinson ICWA 5/2 Manjtag Hudgins CCWA 5/2	3
Carol Luchsinger ICWA 5/2 Josha Robinson ICWA 5/2 Manjag Hudgins ICWA 5/2	3
ManyTas Hudgin CCWA 5/2	3
Tanytas Hudgins CCWA S/	2
	5 6
	5
Britting Cash CCWA 5/23	19
auren Blackwell CCWA 5/22/	ia
tmy laloma CCWA 5/23	119
Ittany Spradley CCWA 5/23	119
Iclaine Pitmon CCWA 5/23	119
acie Harris CCWA 5/23	19
Megan Vaughters Cawn 5/23	lia





Appendix B: Documentation of Public Involvement Activities



Annual Report 2018 - 2019

From:	Emswiler, Samantha				
To:	Brown, Tanya				
Subject:	Re: Bryan Park Water Clean Up - Ethics Club/students				
Date:	Wednesday, May 15, 2019 3:39:13 PM				
Attachments:	57168415 10215728014567589 72473561620545536 o.jpg				
	57341003 10215728012167529 349726722918187008 o.jpg				

There were only two clean ups on April 13th and March 30th with 13 students attending. I have attached 2 pictures from the first cleanup.

Sam E.

From: Brown, Tanya
Sent: Monday, May 13, 2019 11:55:24 AM
To: Emswiler, Samantha
Cc: Dunaway, Gregory
Subject: RE: Bryan Park Water Clean Up - Ethics Club/students

Hello Sam,

Hope this message reaches you doing well. I am following up on the emails below reference the water clean-up projects. Pls provide me the activity dates, participant count and any other supporting documentation, that would be great!

Take care,

Ms. Tanya Brown Assistant Director of College Safety & Security John Tyler Community College 800 Charter Colony Parkway Midlothian, Virginia, 23114 Midlo Office Phone: (804) 594-1414 Chester Office Phone: (804) 768-6633 Mobile Phone: (804) 638-0577 tbrown01@itcc.edu

JOHN Juler COMMUNITY COLLEGE

From: Emswiler, Samantha
Sent: Monday, February 25, 2019 11:24 AM
To: Dunaway, Gregory <Gdunaway@jtcc.edu>; Brown, Tanya <Tbrown01@jtcc.edu>
Subject: Re: Bryan Park Water Clean Up - Ethics Club/students

Yes! We are just starting to plan our water clean ups and I will let you know the dates once we





- Variety of office supplies
- And much more!

These items will be available from this Friday 9 am to 1 pm at Midlothian Campus, Administration Building, Board Room (B207).

Please contact Katie Stanhagen at kstanhagen@jtcc.edu or ext. 1574 with questions. Thank you!

Posted by Stanhagen, Kathryn on Jun 06, 2019

Comments

### Clean the Bay Day - June 1, 2019

### Message from Governor Ralph S. Northam ....

Our beautiful and historic waterways are among the most precious resources here in Virginia. These waterways work for us all day, every day of the year, providing everything from drinking water to tourism dollars. And on one day each year, thousands of Virginians simultaneously work together to improve the condition of our waterways during the annual Clean the Bay Day, picking up litter and debris at sites all across the Commonwealth.

We hope you will consider joining the effort this year as part of Chesapeake Bay Foundation's 31st Annual Clean the Bay Day, to be held Saturday, June 1, 2019, from 9 a.m.-noon at hundreds of sites throughout Virginia.

Your short three-hour commitment, when combined with thousands of other Virginians, has a massive cumulative positive impact. Last year, approximately 6,000 volunteers removed about 134,370 pounds of debris from over 344 miles of stream and shoreline in just three hours.

To register for this event, please visit cbf.org/clean. Some sites do fill up, so please visit the website to sign up for this free event today!

Pam and I will be volunteering on the James River in Richmond, and hope you will be able to participate at a Clean the Bay Day site on June 1st as well.

Sincerely,

### **Ralph Northam**

P.S. Twenty-four Virginia state parks are participating in this year's Clean the Bay Day. Pre-registered volunteers at a participating state park will receive a free park entry pass for the day at that location.



Comments

Storwater Meeting JUNE 4, 10:15 AM Sign-in Steet Name Title BERT THOMPSON DIR. OF FACILITIES, TCC Steve Patterson 1.2 ", NovA Assoc- Director Planning PAL MER. Martha Cardoza DAVID TRIMBLE ENVIRONMENTAL COMPLIANCE OFFICER MARY QOOGNKIN AD CAPITAL PROJECT JOHN PIXIK CAPITAL OUTLAY PROS. MGR Signey Buford Project Manor IGN ( artone The Law Dir. of Facilities/Safety, JTZC Reynolds Michael Verdi Jason Brock Barl & Seperataden / PHILLIP BEADSHAW OPERATIONS MANAGON/CFO, PDCCC Dan Jewett Program Magn VICS Douid Woodus FMS, VCCS James Begley FMS, VCCS Rick Farthing VCCS-FMS pristine Fields VA Highlands C.C. - VP of Finance J PVCC Pebecca spirkhill Timothy Woodson PVCC Facilaties GARLAND FENNICK GLC FACILITIES MARK KRAMER TNCC, Director of Facities SWEC, VPofFinance +A hris Lewis VCC facilities Monagement Ter: Brothers OVCE Facilities Ment Lewis Bryont CVCC VPot Figure

QD) VP Finance à Admin LISA Ridpath VWCC Bailing & Ground Mgr. Matthe Thompson Sr JSRCC Walnt a The licen Sumer NVCC VP Firance Charles Toothmon DCC Filmy Butind Propert Manne 1. david ataby state, state 2117-2:1V Roy Fridding MALY PAMER TINC, Director of Farifice SWECT AF BETTERMINELLA MAN The March 12 Mr. Horden Mr. FUDED BOARD

# Virginia Community College System Stormwater Regulatory Compliance

### What's new in stormwater for the VCCS?

June 4, 2019 Richmond, VA

Lee F. Hixon, Ph.D., P.E. President



H2R Engineering LeeHixon@H2R-Inc.com

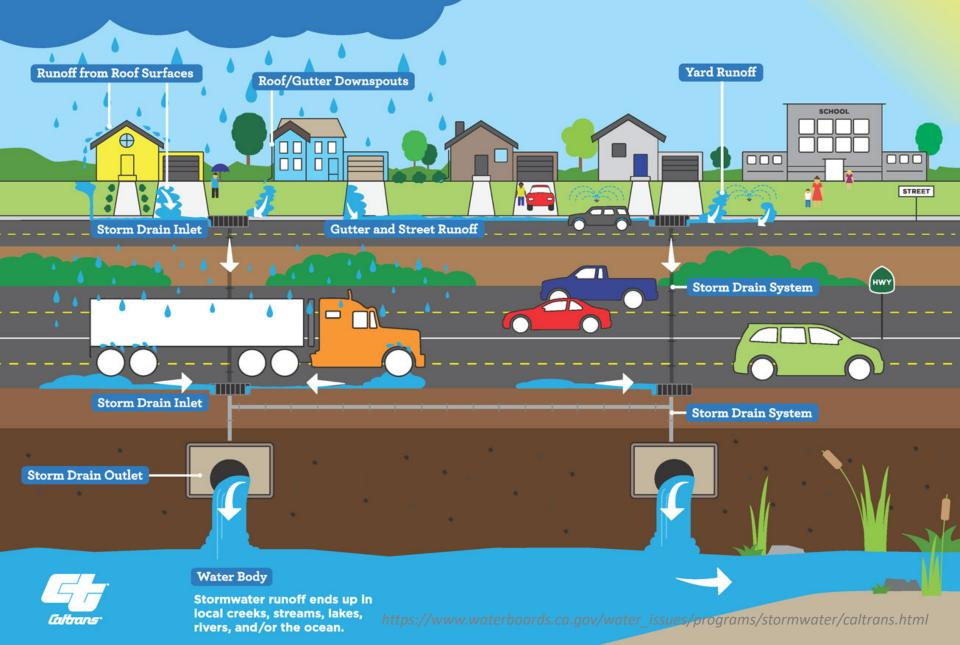




# **Discussion Items**

- Impact of Stormwater
- MS4 Programs (What's New?)
  - ✓ Minimum Control Measures
  - ✓ TMDLs
- Forward Progress
  - ✓ BMP Maintenance
  - ✓ Continued GH/PP Upkeep
  - ✓ Master Planning

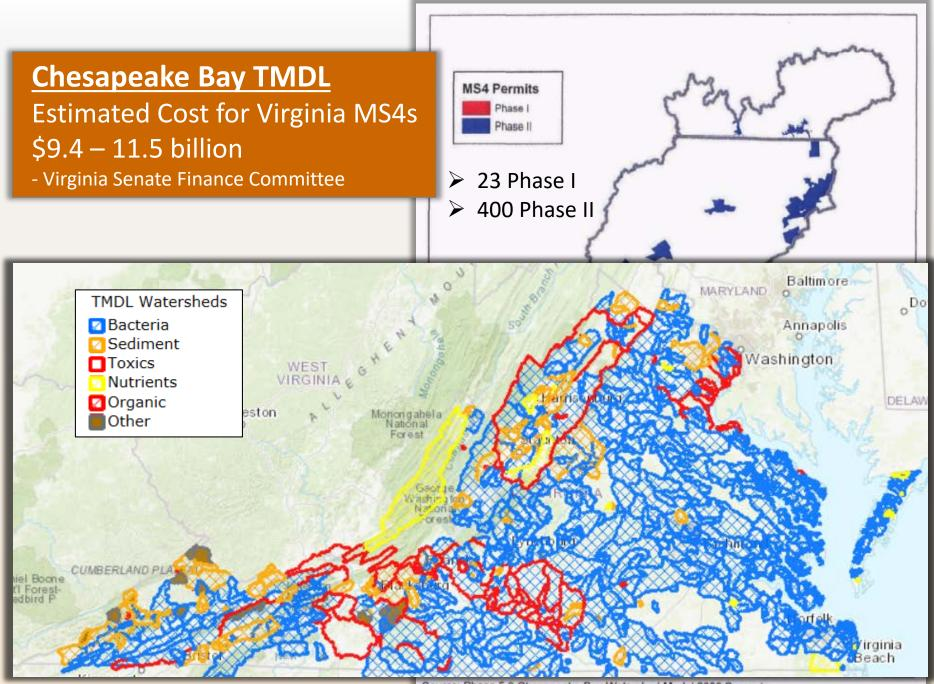
## Stormwater





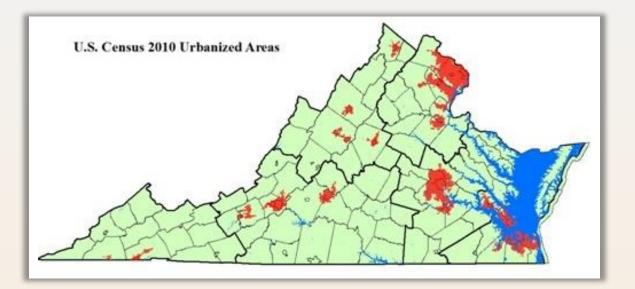







Source: Phase 5.3 Chesapeake Bay Watershed Model 2009 Scenario

# **MS4 Regulated Campuses**





# **MS4 Program Plans**



# **Annual Reporting Forms**

General | MCM1 | MCM2 | MCM3 | MCM4 | MCM5 | MCM6 | TMDLs | Progress



### **Municipal Separate Storm Sewer Annual Report**

Charlottesville Campus

Reporting Period: July 1, \_\_\_\_ to June 30, \_\_\_\_

General Permit No. VAR040108

Effective Date: November 1, 2018 through October 31, 2023.

l	Good Housekeeping/Pollution Prevention Training							
	Date of latest training event:		Click or tap to enter a date.					
	Date of previous training:		Click or tap to enter a date.					
	Has training continued to be provided a minimum of once every 24 months?		🗆 Yes 🗖 No					
	Number of employees that attended the previous training event.		Click or tap here to enter text.					
	Number of employees identified to be required to participate in training (as de by the general permit and program plan).	fined	Click or tap here to enter text.					
	Percent of those identified that attended training.		Click or tap here to enter text.					
	Does the percentage of those identified to be required to attend training attend	?	🗆 Yes 🗖 No					
	Provide a description of the objective of the training event. Click or tap here to enter text.							
	Average quiz score from latest training event.	or tap here to text.						
l	If less than 80% pass rate, provide a summary of training assessment and modifications							
	training event.							
	Click or tap here to enter text.							

## **Public Education & Outreach**

Table BMP-1A-1. Strategies for Public Education and Outreach per the General Permit.					
Strategies <sup>1</sup>	Examples (provided as examples and are not meant to be all inclusive or limiting)				
Traditional written materials	Informational brochures, newsletters, fact sheets, utility bill inserts, or recreational guides for targeted groups of citizens				
Alternative materials	Bumper stickers, refrigerator magnets, t-shirts, or drink koozies				
Signage	Temporary or permanent signage in public places or facilities, vehicle signage, bill boards, or storm drain stenciling				
Media Materials	Information disseminated through electronic media, radio, televisions, movie theater, or newspaper				
Speaking engagements	Presentations to school, church, industry, trade, special interest, or community groups				
Curriculum materials	Materials developed for school-aged children, students at local colleges or universities, or extension classes offered to local citizens				
Training materials	Materials developed to disseminate during workshops offered to local citizens, trade organization, or industrial officials				
<sup>1</sup> Two or more of the strategies must be used each year (i.e. all strategies cannot be signage).					

### What is stormwater?

Stormwater is rainfall or snowmelt that runs off surfaces such as roads, buildings, sidewalks or compacted ground. It can drain directly into streams, rivers and lakes by traveling over these surfaces and through storm drains. These drains, commonly called storm sewers, should not be confused with sanitary sewers that transport wastewater to a treatment plant before discharging to surface waters. Storm water entering storm sewers does not receive any treatment before it flows to surface waters such as lakes and streams.

### What is the problem?

As communities grow, they often experience more storm-water problems due to their increasing impervious areas. Impervious areas reduce the amount of rainwater that can naturally infiltrate into the soil. This causes an increase in the volume and rate of stormwater. It can lead to more frequent and severe flooding, stream bank erosion, and potential damages to public and private property and water quality.

As stormwater drains to surface waters, pollutants are collected, including trash, oil, fertilizers, pesticides, pet waste (viruses and bacteria) and other chemicals. These contaminants can cause public health risks with negative impacts to drinking water sources, recreational waters and aquatic life.



#### Save our waterways!

For more information visit us online at: <u>www.tcc.edu/about-tcc/college-</u> <u>leadership/departments/stormwater</u>

To **report** a suspected or potential non-stormwater discharge to the storm drain, visit the website to complete a report form or use the number below:

#### TCC Pollution Hotline 757-822-1715









## What are Water Quality Standards?

The State Water Control Law mandates the protection of existing high-quality state waters and provides for the restoration of all other state waters. The State has adopted water quality standards that consist of statements and numeric limits that describe water quality necessary to meet and maintain certain designated uses. These standards serve as a tool for accomplishing the purposes of the State Water Control Law. Generally, the standards are intended to protect state waters for swimming and other waterbased recreation, public water supply, wildlife, propagation and growth of aquatic life, and the production of edible and marketable fish and shellfish.

### Which local waters are impaired?

Stormwater from the TNCC campuses ultimately drains to the following impaired surface waters:

- Chesapeake Bay: Impaired due to excessive sediment and nutrients. Both the Hampton and Historic Triangle campuses are within the bay's watershed.
- Back River (Hampton campus) and Powhatan Creek (Historic Triangle Campus): Impaired due to exceedance of water quality standards for bacteria to support recreational use.



### Save our waterways!

For more information visit TNCC;s stormwater management webpage at: <u>tncc.edu/about/environment/stormwater</u>

To **report** a suspected or potential non-stormwater discharge to the storm drain, visit the website or use the contact information below:

**Buildings and Grounds Supervisor** 

Phone: 757-825-3694 Email: <u>masonj@tncc.edu</u>



Dog poop can contaminate our local streams with bacteria if left out in the rain. This bacteria can make people sick. REGULARLY

PICK UP AFTER YOUR PET!







The Peninsula's Community College
Local Water Quality Issues



Danville Community College

# **Public Involvement Opportunities**

Table BMP-2C-1. Public in	nvolvement opport	Table 2 Public Involvement Opportunities			
Opportunity Descrip	tion of Activity <sup>2</sup>	Public involvement opportunities	Examples (provided as example and are not meant to be all inclusive or limiting)		
Types <sup>1</sup> Descrip		Monitoring	Establish or support citizen monitoring group		
	ation in VCCS Conf ater Meeting - Roan	Restoration	Stream or watershed clean-up day, adopt-a- water way program,		
-	ation in VCCS Conf ater Meeting - Roan	Educational events	Booth at community fair, demonstration of stormwater control projects, presentation of stormwater materials to schools to meet applicable education Standards of Learning or curriculum requirements, watershed walks,		
3. Educational event Booth at	Booth at community fair	Disposal or collection events	A committees Household hazardous chemicals collection, vehicle fluids collection		
4. Pollution Impleme prevention program	ent a storm drain ma	Pollution prevention	Adopt-a-storm drain program, implement a storm drain marking program, promote use of residential stormwater BMPs, implement pet waste stations in public areas, adopt-a-street program.		

## **Dedicated Webpage**

General | MCM1 | MCM2 | MCM3 | MCM4 | MCM5 | MCM6 | TMDLs | Progress

#### Thomas Nelson Community College Stormwater (MS4) Annual Webpage Assessment Form

Date completed:

Purpose and Instruction: The intent of this form is to facilitate review of the college's stormwater program webpage to ensure each item required for website posting by the 2018 – 2023 MS4 General permit is provided and maintained. The stormwater webpage should be cross-referenced for each item below. If 'no' is selected for any of the items, the item should be provided on the website as soon as possible to ensure permit compliance. This form is intended for internal use only.

Program Documents								
Item No.	Item	Available on Webpage?	Notes					
1	Current MS4 General Permit	Yes No	The permit can be printed as a pdf from <u>here</u> .					
2	MS4 Permit Coverage Letter from DEQ	Yes No	Coverage letter, as provided to the college by DEQ at the beginning of the permit cycle.					
3	Current MS4 Program Plan	Yes No	With any modification, the Program Plan must be provided on the website within 30 days of the modification.					
4	2018-2019 Annual Report	Yes No N/A	Post on website no later than November 1, 2019.					
5	2019-2020 Annual Report	Yes No N/A	Post on website no later than November 1, 2020.					
6	2020-2021 Annual Report	Yes No N/A	Post on website no later than November 1, 2021.					
7	2021-2022 Annual Report	Yes No N/A	Post on website no later than November 1, 2022.					
8	2022-2023 Annual Report	Yes No N/A	Post on website no later than November 1, 2023.					
9	VCCS Annual Standards and Specifications for ESC and SWM	Yes No	Annually verify with Shelley Bains (sbains@vccs.edu) the latest DEQ-approved version (date on cover).					
10	TNCC Illicit Discharge Detection and Elimination (IDDE) Program Manual	Yes No	Ensure posting reflects the latest revision.					
11	TNCC Good Housekeeping/Pollution Prevention Program Manual	Yes No	Ensure posting reflects the latest revision.					
12	TNCC Post-construction SWM Inspection and Maintenance Program Manual	Yes No	Ensure posting reflects the latest revision.					
13	TNCC Nutrient Management Plans	Yes No N/A	Ensure posting is the current version and each campus (expires on 3-year intervals).					
14	TNCC Chesapeake Bay TMDL Action Plan	Yes No	Ensure posting reflects the latest revision.					
Reporting/I	Input Mechanisms							
Item No.	Item	Available on Webpage?	Notes					
15	Informational discussion regarding illicit discharges, improper disposal, and spills	Yes No	Webpage should describe illicit discharge in general, including impacts from improper disposal and spills.					
16	Informational discussion regarding pollution from land disturbance activities	Yes No	Webpage should describe pollution prevention and erosion & sediment control for construction activities.					
17	Phone number (hotline) for reporting associated with items 15 and 16	Yes No	Clearly identify a hotline number for reporting on illicit discharge concerns. (Also see item 19).					
18	Overview discussion of the MS4 Program Plan and solicitation for input	Yes No	Webpage should describe the purpose of the Program Plan (i.e. BMPs to address permit requirements).					
19	Online reporting associated with items 15, 16, and 18	Yes No	Form should allow for: (1) Selection of the type of report or input (illicit discharge, improper disposal, spill, land disturbance concern, program plan input). Form should also request the date the issue was observed, the location where it was observed, and the source of the concern (i.e. spilled paint).					


# **IDDE Program**

- New for Outfall Information Table
  - ✓ Latitude and longitude;
  - ✓ Discharge to impaired water per the Virginia 2016 305(b)/303(d) Water Quality Assessment Integrated Report;
  - Predominant land use for each outfall discharging to an impaired water; and
  - ✓ Any EPA approved TMDLs for which the college is assigned a wasteload allocation (review and update annually by October 1st).
- Prohibition of illicit discharge
  - ✓ Language for inclusion in future Student Handbooks and Standards of Conduct for Employees

# **ESC/SWM Standards & Specifications**

- ESC and SWM for Construction
  - Provide latest version of webpage
  - Minor revisions as noted in revision table





# **ESC/SWM Standards & Specifications**

TABLE OF CONTENTS				LD-01 - Land Disturbance Application Form Project Code: 260	Virginia's		
1.0 1.1 1.2 2.0 2.1	1       Structure and Implementation			VCCS LAND DISTURBANCE APP Instruction: This form shall be completed, typically by the design eng plan submissions for projects involving land disturbance activities on Section 2 the VCCS Annual Standards and Specifications for ESC and S	zineer preparing the plans, and included with all VCCS owned properties and campuses. Refer to		
2.2 2.3 3.0	APPENDICES						
3.1	Appendix A	Statewide Coverage Map of V	CCS	Properties			
	Appendix B	Land Disturbance Application	Forr	m (LD-01)			
3.2	Appendix C1	VCCS ESC Plan Preparer/Plan Reviewer Checklist (LD-02A)					
	Appendix C2	VCCS SWM Plan Preparer/Plan Reviewer Checklist (LD-02A)					
	Appendix D1	DEQ Annual Standards and Sp	ecifi	ication Entity Information Forr	n		
3.3	Appendix D2	VCCS AS&S Preconstruction M	leet	ing Form (LD-03)			
	Appendix E1	VCCS Construction Site Inspection Form for Land Disturbance < 1-acre (LD-04A)					
3.4	Appendix E2	VCCS Construction Site Inspection Form for Land Disturbance ≥ 1-acre (LD-04B)					
4.0 4.1	Appendix F	VCCS SWM Facility Certification Form (LD-05)					
	Appendix G	VCCS Contractor Notification of Completion of Land Disturbance Activities (LD-06)					
4.2	Appendix H	DEQ Notice of Termination Form					
	4.2.3 Modifications to Approve	d Diana 17	_				

	11210	incurrence to reprote a riansi			
	4.2.4	Approval of SWM Facility Record Drawings	17		
	4.2.5	VCCS Termination of Land Disturbance	17		
	4.2.6	Project Tracking and Notification	17		
5.0	POST-	CONSTRUCTION	18		
5.1	Mai	intenance of SWM Facilities	18		
5.2	Pos	t Construction Inspections	18		
5.3	Record Retention				

Applicant (Print):						
Applicant Signature:						
Information below to be completed by VCCS						
VCCS has verified receipt of all of the applicable submittal items identified above on, initiating the 45 day VCCS review period. Comments or an approval letter resulting from the review will be provided to the applicant listed above. Received by:						

# **Electronic BMP Reporting**

General | MCM1 | MCM2 | MCM3 | MCM4 | MCM5 | MCM6 | TMDLs | Progress

### BMPs associated with land disturbance ≥ 1-acre

Stormwater Construction General Permit System https://apps.deq.virginia.gov/swcgp




BMPs associated with land disturbance < 1-acre

Virginia BMP Warehouse https://apps.deq.virginia.gov/BMP



# **SWPPP Reassessment**

- Stormwater Pollution Prevention Plan (SWPPP)
  - SWPPPs require
    - Minimum annual inspection & maintenance requirements for source controls (with documentation in SWPPP)
  - Requirement can be removed if no longer qualifying
    - ✓ Remove from program documents
    - ✓ Removes some permit requirements
    - ✓ Annually reassess



# **SWPPP Reassessment**

- Any of the following occur and are expected to have exposure to stormwater
  - Areas where residuals remain from using, storing or cleaning machinery or equipment;
  - ✓ Materials or residuals on the ground from spills or leaks;
  - ✓ Material handling equipment;
  - Materials or products that would be expected to be mobilized in stormwater runoff during loading or unloading or transporting activities;
  - ✓ Materials or products stored outdoors (except final products for outside use where exposure to stormwater does not result in the discharge of pollutants);
  - Materials or products that would be expected to be mobilized in stormwater runoff contained in open, deteriorated or leaking storage drums, barrels, etc.;
  - ✓ Waste material except waste in covered, non-leaking containers;
  - ✓ Application or disposal of process wastewater; or
  - ✓ Particulate matter or visible deposits of residuals from roof stacks, vents or both not otherwise regulated (i.e., under an air quality control permit).

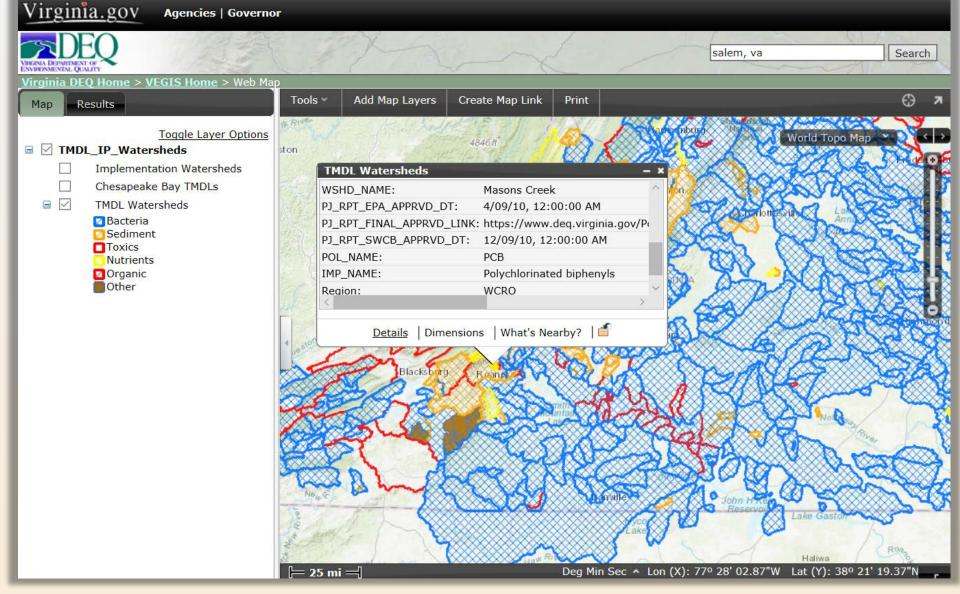
# Local TMDLs

General | MCM1 | MCM2 | MCM3 | MCM4 | MCM5 | MCM6 | TMDLs | Progress

### > Applicability

- Assigned a waste load allocation to the college and approved prior to July 1, 2013
  - ✓ Already identified and Action Plans in place
  - ✓ Update Action Plans for consistency with new permit
    - Incorporation of specific strategies (bacteria, PCBs)
    - Update by May 1, 2020
- Assigned a waste load allocation to the college and approved between July 1, 2013 – June 30, 2018
  - ✓ Determine if WLAs assigned to college
    - Develop action plan, as applicable
    - Develop/Initiate Implementation May 1, 2020

Agencies | Governor



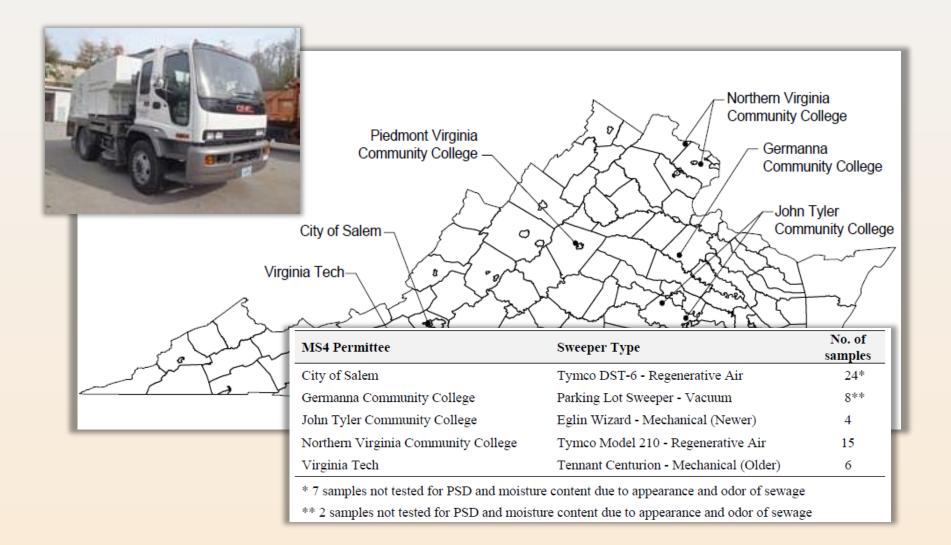
# **Chesapeake Bay TMDL**

General | MCM1 | MCM2 | MCM3 | MCM4 | MCM5 | MCM6 | TMDLs | Progress

Phase II Action Plans due to DEQ no later than Nov. 1, 2019
 ✓ Minimum 15-day pubic comment period

Option	Summary of Computational Methods				
Structural BMPs	Specified % reduction in load to BMP per BMP type. For enhancements, difference in between pre- and post-load reduction.				
Land Use Change	Apply specified POC reductions per unit area for various conversion scenarios.				
Forest Buffers	Credit for the buffer area computed same as for land use change. Specified % reduction in loads draining to the buffer.				
Urban Nutrient Management	Based on site risk level, % removal in loadings from the managed area specified for TN and TP.				
Urban Stream Restoration	<ul><li>(1) Interim rates (mass reduction/length); or</li><li>(2) Use of one of four protocols based on type of restoration effort (three require measurements).</li></ul>				
Street Sweeping	Assigned removal efficiencies, dependent on frequency of sweeping and sweeper type based on modeling effort.				

# **Street Sweeping Efforts**



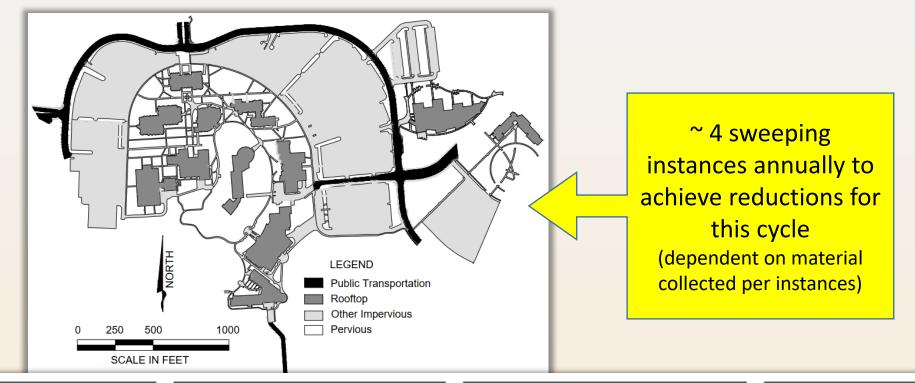
# **Street Sweeping Efforts**

General | MCM1 | MCM2 | MCM3 | MCM4 | MCM5 | MCM6 | TMDLs | Progress

### Summary of results thus far

Surface	Days Since		Nutrient (mg/kg)		PSD Range in µm (%)					
Туре	Runoff	TN	ТР	< 250	250-420	420-841	841-2,000	> 2,000		
	$\leq 2$	203	15	13.0	6.6	9.6	24.5	43.8		
Streets	> 2	408	51	22.4	10.8	17.8	26.1	14.5		
-	% Increase	+101	+240	+72	+64	+85	+7	-67		
Declaime	$\leq 2$	110	10	12.3	12.3	16.0	25.9	29.7		
Parking -	> 2	277	54	27.9	16.6	22.3	20.0	10.2		
Lots –	% Increase	+152	+440	+127	+35	+ <i>39</i>	-23	-66		
							1			
Susceptible to runoff & associated with suspended sediment in receiving waters										

## **Chesapeake Bay TMDL**



Surface	Days	TP (< 250 μm)			TN	N (< 841	TSS (< 841 μm)	
Туре	Since Runoff	(mg/kg)	(%)	(lbs/ton)	(mg/kg)	(%)	(lbs/ton)	(lbs/ton)
Streets	$\leq 2$	586.2 -	13.0	0.149	662.6 -	29.2	0.335	571
Streets	> 2		22.4	0.257		51.0	0.585	998
Parking	$\leq 2$	586.2 -	12.3	0.141	477.0 -	40.6	0.466	794
Lots	> 2		27.9	0.320		66.8	0.766	1,307

# **BMP Inspection/Maintenance**

- DEQ Certification (required)
- Common issues
  - Vegetation maintenance
    - Inspection accessibility
    - Match to plans (i.e. bioretention)
    - Trees on embankments
  - Clogging
  - Algae
  - Invasive specifies
  - Slope stabilization (erosion)
  - Loss of design volume





# **Good Housekeeping**

General | MCM1 | MCM2 | MCM3 | MCM4 | MCM5 | MCM6 | TMDLs | Progress

### Common issues

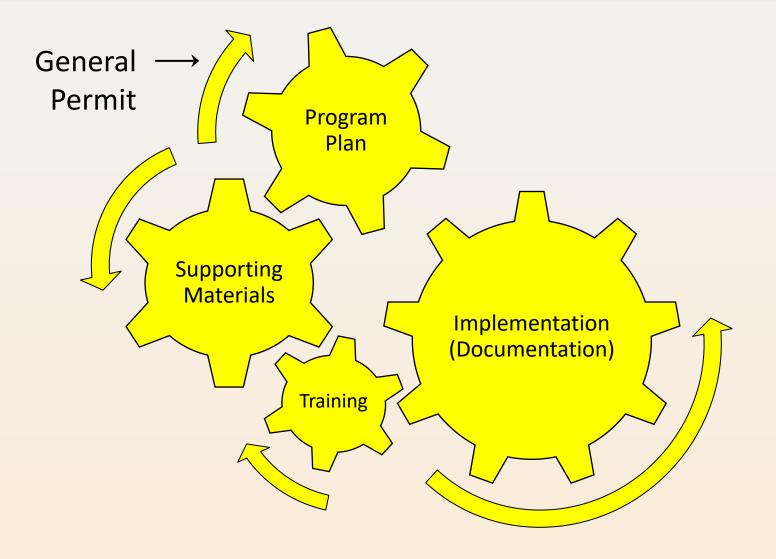
- Soluble materials exposed to rainfall
- Leaky equipment and vehicles
- Open dumpsters
- Lack of perimeter controls
- Unlabeled containers







# **Good Housekeeping**



## **Master Planning**

General | MCM1 | MCM2 | MCM3 | MCM4 | MCM5 | MCM6 | TMDLs | Progress

### Piedmont Virginia Community College Main Campus - Charlottesville




25-year Stormwater Master Plan



Piedmont Virginia Community College 501 College Drive Charlottesville, VA 22902

May 2016



# Summary

General | MCM1 | MCM2 | MCM3 | MCM4 | MCM5 | MCM6 | TMDLs | Progress

## New MS4 Permit

- Updated program documents
- TMDL implementation
- Stnds. & Specs
  - Updated program documents
- Program Maintenance
  - Continued compliance



# Thank you! Questions?